

Tuesday 19 October 2021 – Morning

A Level Geography

H481/03 Geographical debates

Resource Booklet

Time allowed: 2 hours 30 minutes



INSTRUCTIONS

- Use the Resource Booklet to answer the questions in Section A.
- · Do not send this Resource Booklet for marking. Keep it in the centre or recycle it.

INFORMATION

· This document has 4 pages.

Fig. 1 The greenhouse effect

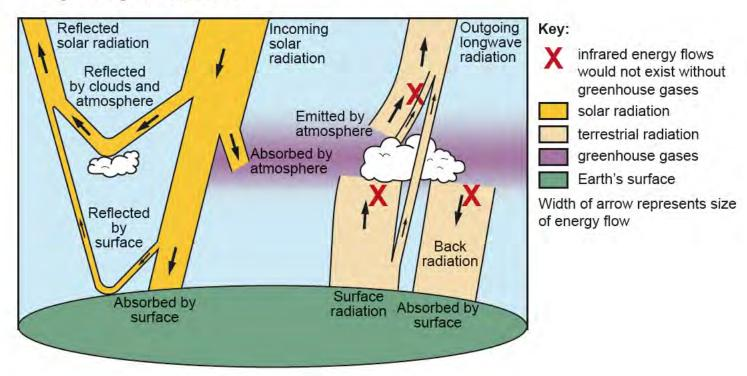
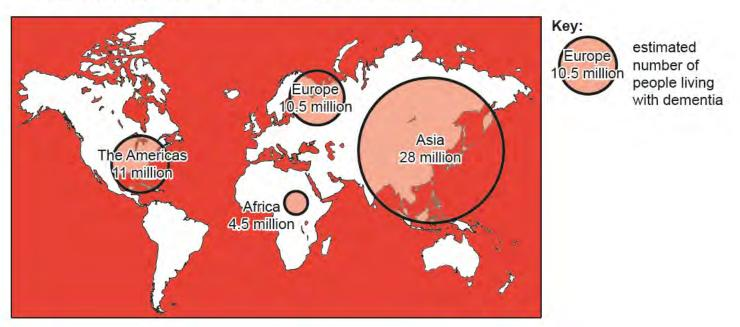


Fig. 2 Global distribution of people living with dementia in 2015



© OCR 2021 H481/03/RB Oct21

Fig. 3 The pattern of circulation in the North Atlantic


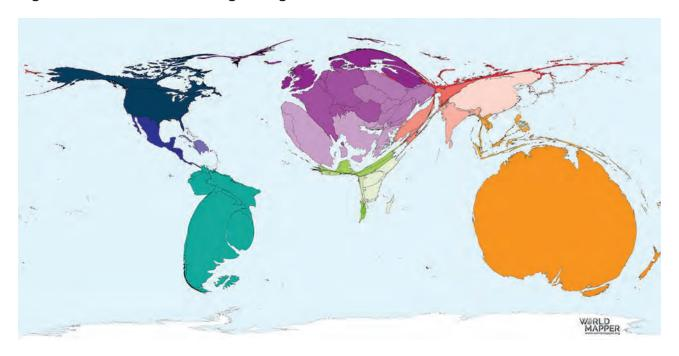


Fig. 4 Global distribution of organic agriculture in 2015



The size of the country represents the proportion of all organic agricultural hectares in the world that are farmed in that country.

Colours are used to distinguish between different countries.

Fig. 5 Part of a rift valley in Iceland





Copyright Information

OCR is committed to seeking permission to reproduce all third-party content that it uses in its assessment materials. OCR has attempted to identify and contact all copyright holders whose work is used in this paper of avoid the issue of disclosure of answer-related in ormation to candidates all copyright acknowledgements are reproduced in the OCR Copyright Acknowledgements Booklet his is produced or each series of examinations and is reely available to download from our public website (www.ocr.org.uk) a ter the live examination series

OCR has unwittingly ailed to correctly acknowledge or clear any third-party content in this assessment material OCR will be happy to correct its mistake at the earliest possible opportunity

For queries or urther in ormation please contact he OCR Copyright eam he riangle Building Sha tesbury Road Cambridge CB2 8EA

OCR is part of the Cambridge Assessment Group Cambridge Assessment is the brand name of University of Cambridge Local Examinations Syndicate (UCLES) which is itself a department of the University of Cambridge

© OCR 2021 H481/03/RB Oct21